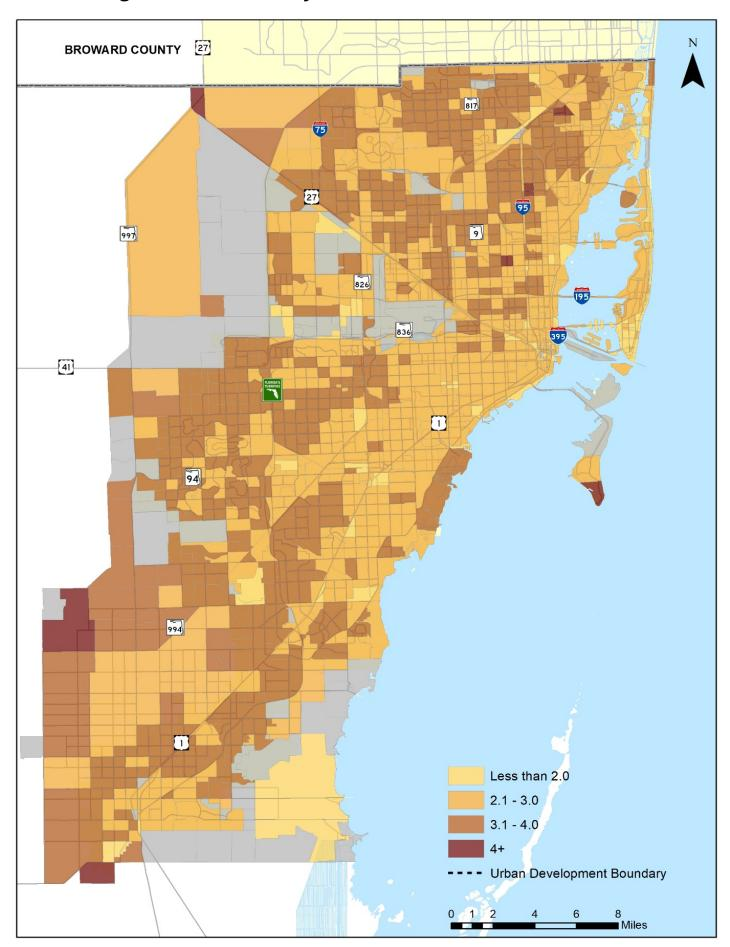


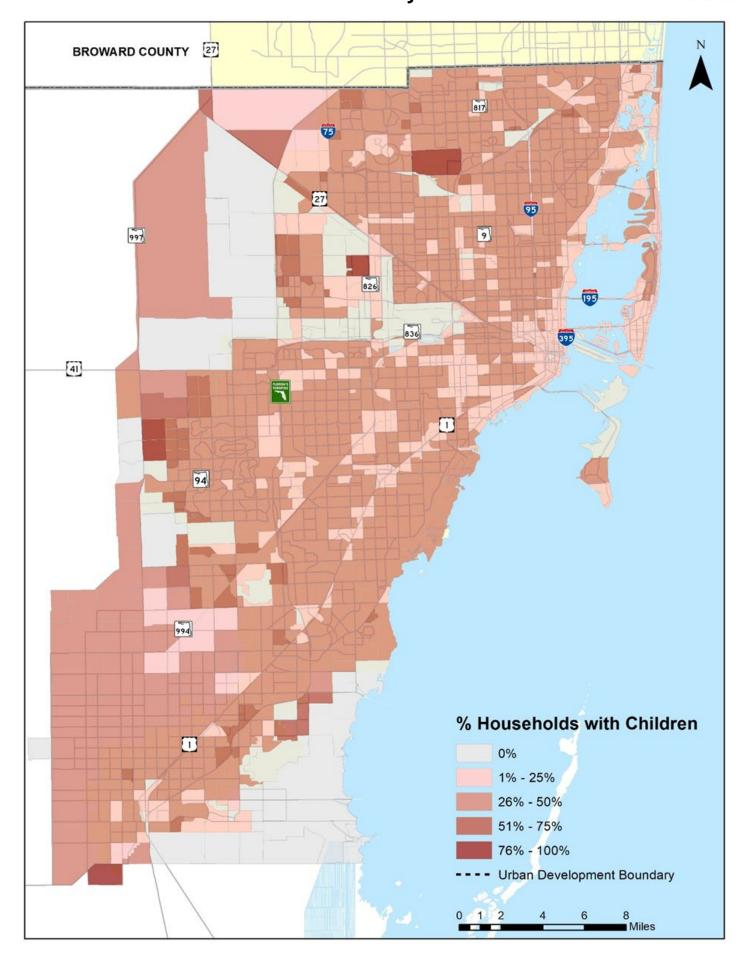
MIAMI-DADE TRANSPORTATION PLANNING ORGANIZATION

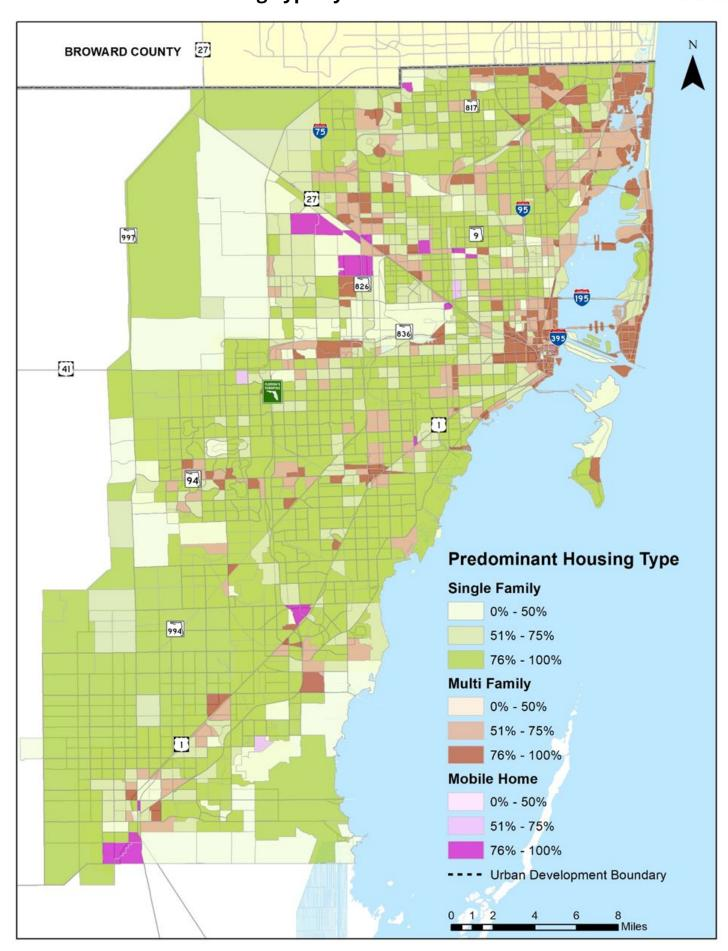


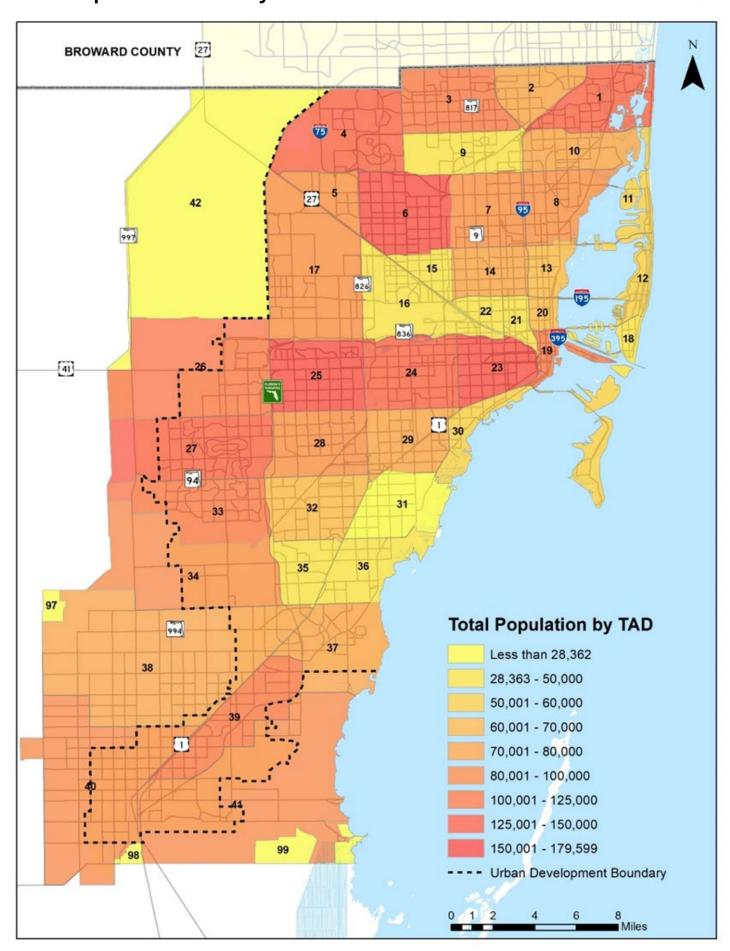
Socioeconomic Data Maps for the Year 2045

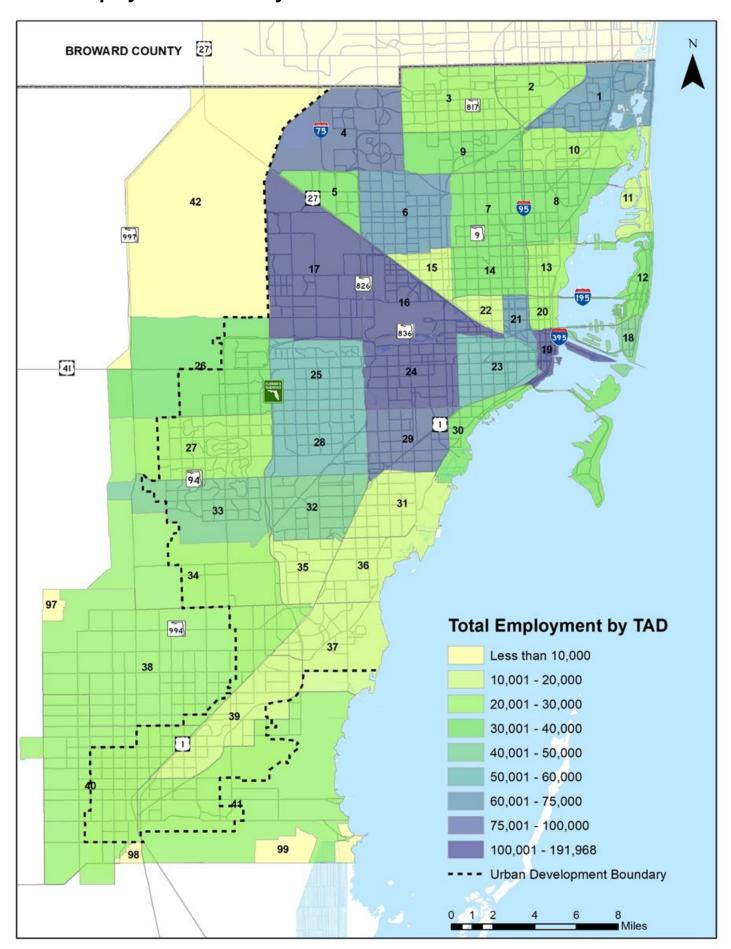




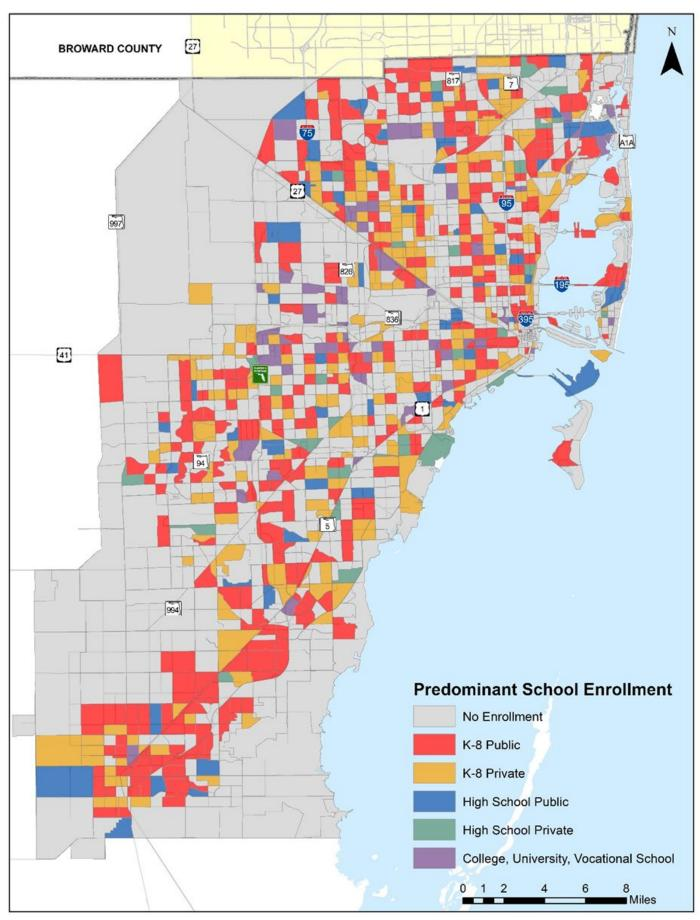


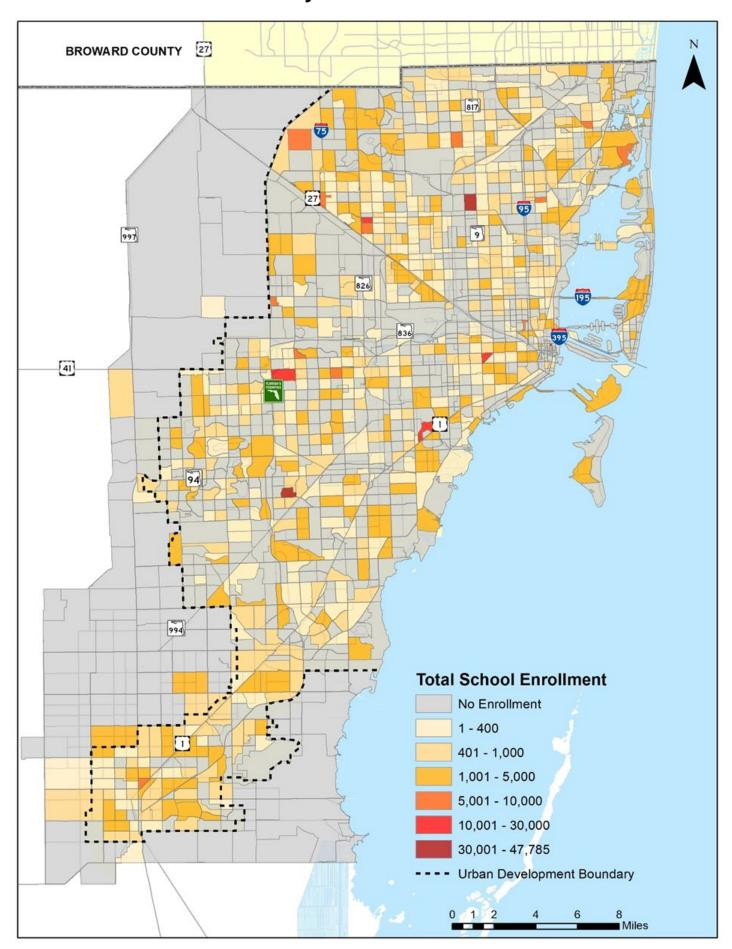






2045 School Enrollment in Primary and Secondary Education by TAZ







Learn More by Visiting: www.miamidadetpo.org/

